

Fourteen Island
Mink Lakes
Association

Planning on a Subwatershed Basis

Gord Rodgers

B.Sc., MES

President, Fourteen Island and Mink Lakes Association;

Chair, Frontenac Stewardship Counci

Environmental planner

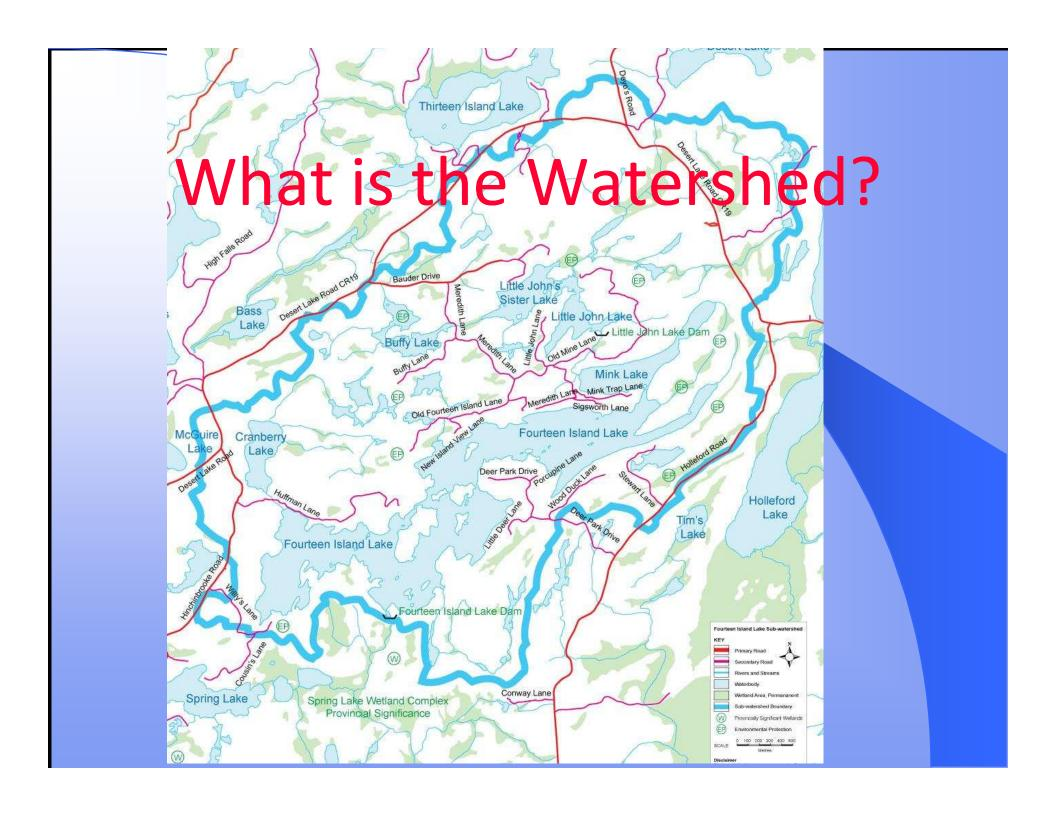
French Planning Services Inc. and GKR Consulting

Lake Links October 29, 2011









Why Plan Based on a Watershed?



What Were Our Goals?

To Plan on an Ecological Basis





To BroadenCommunityInvolvement

1. The First Step



2. Establish Commonalities

VALUES:

- Tranquility
- Enjoying nature, esp. loons
- Fishing
- Clean water
- Natural shorelines
- Lack of boat traffic, jet skiis
- Sense of community
- Unobtrusive buildings
- Remote, but close to Kingston

ISSUES:

- Water wality
- Faulty septic systems
- Disappearing species
- Noise and light pollution
- Future development
- Invasive & exotic species
- Natural shorelines
- Water levels
- Fire protection/policing

3. Find/Analyze Information

FOR FIVE LAKES – THE COMPLETE WATERSHED

Natural Environment

Water Quality & Quantity

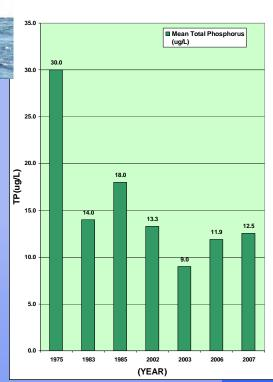
Fisheries & Fishing

Social & Recreational

Emergency & Municipal Services

Land Use & Development





FOURTEEN ISLAND LAKE P LEVELS

4. Build/Retain Interest


 Offer something for all parts of the watershed





Keep people informed & engaged

What Did We Accomplish?



1. Increased Membership

Lake	Total #	#Yr.	#Members	
	Properties	Round	2007	2011
Buffy*	11	5	1	4
L. John Sister*	15	7	3	7
Little John*	10	4	1	2
Mink	15	4	5	8
14 Island	81	21	44	54
TOTALS	132	41	54	75

2. A Watershed-Based Lake Stewardship

Plan

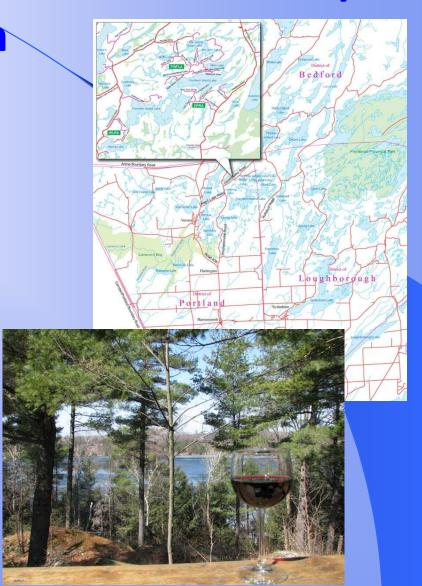


Fourteen Island and Mink Lakes
Lake Stewardship Plan
Report and Recommendations

August 2010



To Protect and Enhance for Today and the Future



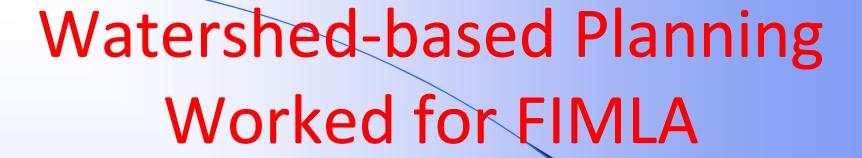
3. Increased Stewardship Actions

WATERSHED-BASED:

- Species List
- Water Quality Monitoring
- Water Level Monitoring
- Fishery Assessment & Rehabilitation







- We planned on the basis of an ecological feature, the watershed
- We broadened our community involvement in the watershed
- We continue our Action Plan on the watershed level

Thanks for listening



